
SOIL EROSION EVALUATION IN THE RASTOCKI POTOK WATERSHED OF MONTENEGRO USING THE EROSION POTENTIAL METHOD

V. Spalevic^{1*}, D. Vujacic¹, G. Barovic¹, I. Simunic², M. Moteva³, V. Tanaskovikj⁴

^{1*}Department of Geography, Faculty of Philosophy Niksic, University of Montenegro
 ²Faculty of Agriculture, University of Zagreb, Croatia
 ³University of Architecture, Civil Engineering and Geodesy, Dpt. of Land Management, Sofia, Bulgaria

⁴Agricultural Sciences and Food, Ss. Cyril and Methodius University, Macedonia

*corresponding author: velibor.spalevic@gmail.com

Abstract

Soil erosion is the most important factor of land degradation worldwide, causing significant environmental problems in the region of South East Europe also. We studied soil erosion processes in the RastockiPotok Watershed of Montenegro using the Erosion Potential Method (EPM) of Gavrilovic, which is created in Yugoslavia and is the most suitable on catchment level for the watershed management needs in this Region. The peak discharge (Qmax) is calculated on 150 m³s⁻¹ and there is a possibility for large flood waves to appear in the studied basin. According to our analysis, the coefficient fs, (portion under forest) is 0.45; ft (grass) is 0.41 and fg (bare land) is 0.14 and the coefficient of the river basin planning, Xa, is 0.52. Real soil losses, Gyr, were calculated on 1472m³yr⁻¹, specific 250m³km⁻²yr⁻¹. The value of the Z coefficient of 0.488indicates that the studied watershed belongs in the Destruction Category III: the erosion process is medium. This study confirmed the findings of the other Balkan researchers that the EPM method of Professor Gavrilovic is a useful tool for calculating sediment yield in the South East Europe.

Keywords: Montenegro, watershed, soil erosion, runoff, Erosion Potential Method (EPM)

Introduction

Soil is an essential resource for the food chain and our society. Soil formation is a slow process, while soil destruction can be rapid. Hence, soil is considered a non-renewable resource, and its sustainability is important. Among the threats to soil is erosion, which is a natural phenomenon that can be impacted by global change (Paroissien, 2015).

The issue of sediment yield and runoff and their factors is one of the hot spots in hydrological science. Various studies show that sediment yield and runoff in a river basin are mainly affected by local natural conditions, such as precipitation, vegetation coverage, terrain, lithology, and soil structure, as well as human activities (Xu 2006). Quantitative information on sediment yield and runoff is needed for erosion risk assessment. Besides field and laboratory investigation, erosion risk models have proved to be good tools to understand these processes (Boardman, 2006).

This study aims to estimate the annual sediment yield, due to rainfall and runoff, at theoutlet of RastockiPotok River basin, which is located in north Montenegro. The main processes quantified in the study are runoff resultingfrom rainfall, soil erosion due to rainfall and runoff, inflow of soil erosion products intostreams, and sediment transport in streams. The quantification leads to the computation of sediment yield at the basin outlet.

Erosion Potential Method (EPM) of Gavrilovic (1972) was chosen for this study as it is widely used in different studies in the Region (Bosnia and Herzegovina, Macedonia, and Serbia). Blinkov and Kostadinov (2010) evaluated applicability of erosion risk assessment methods for the Balkan region, considering dependence on scale and different needs. The EPM was, according to them, the most suitable for the watershed management needs in this Region. The EPM model was earlier validated for simulating the processes of soil erosion and

sediment transport over the Polimlje River Basin in North of Montenegro (Spalevic, 2011).

The new detailed report about the state of the runoff and sediment yield in this format may be used further in watershed management sector of Montenegro, illustrating the possibility of modelling of sediment yield with such approach.

Materials and methods

We studied the area of the Rastocki Potok drainage basin (6 km²), a right-hand tributary of the river Lim.In terms of geomorphology and climate, it is a part of the natural entity of the Bijelo Polje Valley of the Polimlje region, North of Montenegro (Figure 1).

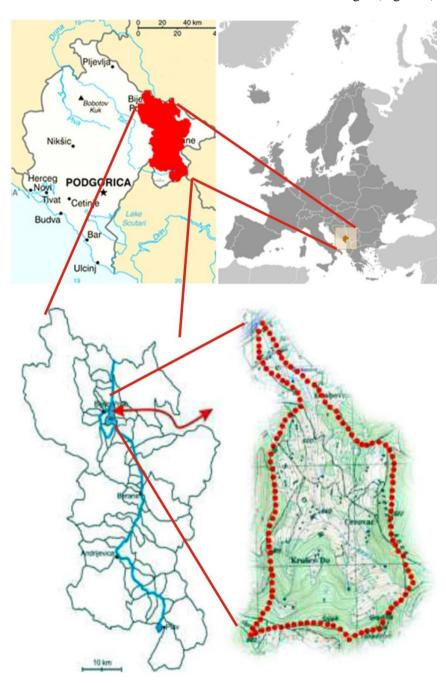


Figure 1. Study area of the Rastocki drainage basin

The river basin of Rastocki Potok stretches from its inflow to the River Lim (H_{min} , 540 m) to the tops of the hills over the villages

Cerovar and Krusev Do where the H_{max} is 1278m. There is a flat area on the lower alluvial terrace close to the inflow of the

RastockiPotok to the River Lim. The average river basin decline, $I_{\rm sr}$, is calculated at 25.5% and indicates that steep slopes prevail in the studied river basin. The average river basin altitude, $H_{\rm sr}$, is calculated at 840 m; the average elevation difference of the river basin, D, is 300 m.

The detailed information on the soil erosion processes were collected during the field visit. This includes also the analysis of the status of plant cover, the type of land use, and the measures to reduce the erosion processes, as well as determination of the slopes, specific lengths, the exposition, the depth of the erosion base and the density of erosion rills.

We used the data of Soils of Montenegro (Diuretic and Fustic, 2000) for the studied area of the RastockiPotok. Furthermore, some pedological profiles had been reopened, and soil samples were taken for physical and chemical analysis. The granulometric composition of the soil was determined by the pipette method: the soil samples were air-dried at 105°C and dispersed using sodium pyrophosphate. The soil reaction (pH in H₂O determined nKCl) was with potentiometer. The total carbonates were determined by the volumetric Scheibler method; the content of the total organic matter was determined by the Kotzman method; easily accessible phosphorous and potassium were determined by the Al-method, and the adsorptive complex (y1, S, T, V) was determined by the Kappen method (Spalevicet al., 2013).

Understanding of soil erosion processes is essential in appreciating the extent and causes of soil erosion and in planning soil conservation. According to the previous experience in the Region, the most reliable method for determining the sediment yields and the intensity of the erosion processes for the studied area is the Erosion Potential Method (EPM). This method was created, developed, and calibrated in Yugoslavia (Gavrilovic, 1972).

With the increased computing powers of the last 20to 30 years, there has been a rapid increase in the exploration of catchment erosion and sediment transportthrough the use

of computer models (Merritt et al., 2003) and have also been demonstrated in Montenegro, specifically in the Region of Polimlje (Barovic and Spalevic, 2015; Fustic and Spalevic, 2000; Gazdic et al., 2015; Spalevic et al., 2015a; Spalevic et al., 2015b; Spalevic et al., 2015c; Spalevic et al., 2015d; Spalevic et al., 2015e; Spalevic et al., 2014a; Spalevic et al., 2014b; Spalevic et al., 2014c; Spalevic et al., 2014d; Spalevic et al., 2013a; Spalevic et al., 2013b; Spalevic et al., 2013c; Spalevic et al., 2013d; Vujacic&Spalevic, 2015). That approach was used in the research on the RastockiPotok river basin.

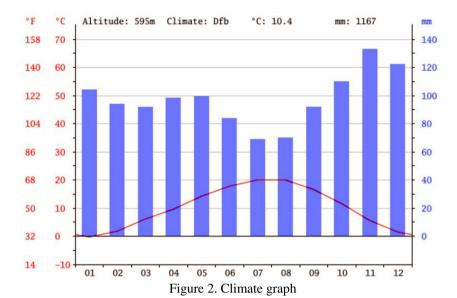
These methods involve several steps: data acquisition, model specification and estimation (Madureiraa et al., 2011). We used the program package Intensity of Erosion and Outflow - IntErO (Spalevic, 2011) in this research. This program is an integrated, more modern second-generation version of the program "Surface and Distance Measuring" (Spalevic, 1999) and the program "River basins" (Spalevic, 2000). We used this program to obtain data on forecasts of maximum runoff from the basin and the intensity of the soil erosion. The EPM is embedded in the algorithm of IntErO computer-graphic method.

Results and discussion

Climatic characteristics. The climate and human pressure on the land in the Rastocki Potok river basin is very variable. The area is characterised by short, fresh, dry summers; rainy autumns and springs, and cold winters. The absolute maximum air temperature is 39.2°C. Winters are severe, so much so that negative temperatures can fall to a minimum of -27.6°C.

The temperatures are highest on average in July, at 20.8 °C. January is the coldest month, with temperatures averaging -5.6 °C.

It is well well-known fact that the precipitations and runoff are direct driving forces of soil erosion and sediment transport. The least amount of rainfall occurs in July (and August). Most of the precipitation here falls in November (Figure 2).



The average annual air temperature, t_0 , is 8.9°C. The average annual precipitation, H_{yr} , is 873.7 mm. Temperature coefficients for the region, T, is calculated at 0.99. The torrential rain, hb, is calculated at 157.6 mm.

The geological structure of the area consists mainly of Paleozoic clastic, carbonate and silicate volcanic rocks and sediments of the Triassic, Jurassic, Cretaceous-Paleogene and Neogene sediments and Quaternary. In the structural-tectonic sense, the area belongs to

the Durmitor geotectonic unit of the inner Dinarides of Northern and North-eastern Montenegro (Zivaljevic, 1989).

In order to define the permeability of the rocks of the studied area we used both: the Geological Atlas of Serbia (Dimitrijevic, 1992) and Geological Map of Montenegro (Zivaljevic, 1989) and extracted a map of permeability for the study area.




Figure 3: The structure of the river basin, according to bedrock permeability (fpp: medium; fo: low permeability)

The coefficient of the region's permeability, S1, is calculated to be 0.98. Within the studied basin, the area with medium permeable rocks (class fp) is 7% and the rest has poor permeability (class fo) is 93%.

Soil characteristics of the area. According to the results of the filed visits and

supplementary laboratory analysis, but also using the previous research data of the project Soils of Montenegro (1964-1988) of the team of the Biotechnical faculty (Fustic & Djuretic, 2000), the most common soil types in the studied river basin are: Dystric Cambisols and Eutric Cambisols.

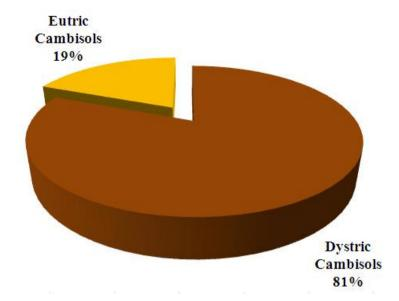


Figure 4: The structure of the river basin, according to the soil types

Land use. The structure of the Rastocki Potok watershed, according to the land use is presented in the Figure 5.

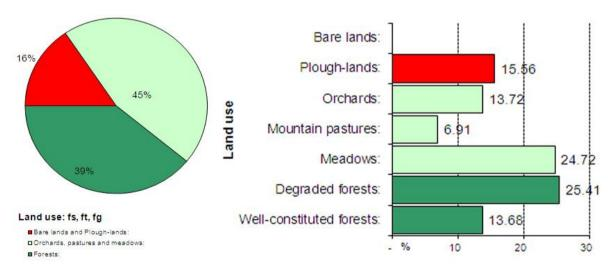


Figure 5: The structure of the river basin, according to the land use

According to our analysis, the coefficient f_s , (part of the river basin under forests) is 0.39, f_t (grass, meadows, pastures and orchards) is 0.45 and f_g (bare land, plough-land and ground without grass vegetation) is 0.16.

The coefficient of the river basin planning, X_a, is 0.54. Of the total river basin area, related to the river basin structure, degraded forests are the most widespread form (25.41%). The proportion is further as follows: Meadows, 24.72%; Plough-lands, 15.56%; Orchards and

vineyards, 13.72%; Well-constituted forests, 13.68%; Mountain pastures, 6.91%.

Soil erosion. The dominant erosion form in the study area is sheet erosion with the uniform detachment and removal of soil and sediment particles from the soil surface by overland flow and raindrop impact distributed across slopes of the watershed. It has taken place in all soils on slopes, being the most pronounced on steep slopes with scarce or denuded vegetation cover.

We used the software IntErO to process the input data required for calculation of the soil erosion intensity and the peak discharge.

A complete report for the Rastocki Potok river basin is presented in Table 1.

Table 1. Part of the IntErO report for the RastockiPotok Watershed

Table 1. Part of the IntErO report for the I	RastockiPotok	Watershed	T
Input data			
River basin area	F	5.88	km²
The length of the watershed	O	10.55	km
Natural length of the main watercourse	Lv	3.24	km
The shortest distance between the fountainhead and			
mouth	Lm	2.97	km
River basin length measured by a series of parallel	Dilli	2.71	KIII
lines	Lb	4.44	km
The area of the bigger river basin part	Fv	3.46	km²
	Fm		
The area of the smaller river basin part		2.42	km²
The area between the two neighboring contour lines	fiz	0.76	km²
Altitude of the first contour line	h0	600	m
Equidistance	Δh	100	m
The lowest river basin elevation	Hmin	540	m
The highest river basin elevation	Hmax	1278	m
Very permeable products from rocks	fp	0	
Medium permeable rocks	fpp	0.07	
Poor water permeability rocks	fo	0.93	
A part of the river basin under forests	fš	0.39	
Grass, meadows, pastures and orchards	ft	0.45	
Bare land, plough-land and ground without grass	11	0.43	
vegetation	fg	0.16	
The volume of the torrent rain	hb	157.6	mm
			mm
Incidence	Up	100	years
Average annual air temperature	t0	8.9	°C
Average annual precipitation	Hyr	873.7	mm
Types of soil products and related types	Y	1.2	
River basin planning, coefficient of the river basin			
planning	Xa	0.54	
Numeral equivalents of visible erosion process	φ	0.28	
Results:			
Coefficient of the river basin form	A	0.64	
Coefficient of the watershed development	m	0.38	
Average river basin width	В	1.32	km
(A)symmetry of the river basin	a	0.35	
Density of the river network of the basin	G	0.55	
Coefficient of the river basin tortuousness	K	1.09	
Average river basin altitude	Hsr	840.01	m
Average elevation difference of the river basin	D	300.01	m
Average river basin decline	Isr	25.49	%
The height of the local erosion base of the river basin	Hleb	738	m
Coefficient of the erosion energy of the river basin's relief	Er	150.86	
Coefficient of the region's permeability	S1	0.98	
Coefficient of the vegetation cover	S2	0.75	
Analytical presentation of the water retention in inflow	W 2~DEAL	1.7325	m
Energetic potential of water flow during torrent rains	2gDF^1/2	186.03	m km s
Maximal outflow from the river basin	Qmax	150.81	m³ s-1
Temperature coefficient of the region	T Z	0.99	
Coefficient of the river basin erosion	_	0.488	m3 rm-1
Production of erosion material in the river basin Coefficient of the deposit retention	W yr Ru	5476.8969 0.269	m³ yr-1
Real soil losses		1472.09	m³ yr-1
Real soil losses per km ²	G yr G yr km²	250.39	m³ km-2 yr-1
IVORI SOII 1088E8 PEI KIII	O yı Kili	230.39	iii kiii yi

(A) symmetry coefficient indicates that there is a possibility for large flood waves to appear in the river basin. The value of G coefficient of 0.55, indicates there is medium density of the hydrographic network.

The value of 25.49% indicates that in the river basin prevail steep slopes. The value of Z coefficient of 0.488 indicates that the river basin belongs to III destruction category. The strength of the erosion process is medium, and according to the erosion type, it is surface erosion.

The value of 250.39 m³ km² yr⁻¹indicates, according to Gavrilovic, that the river basin is a region of very weak erosion.

Conclusion

Several factors influenced the erosion processes in the territory of the RastockiPotok river basin. The most significant factors are the area's climate, relief, geological substrate and pedological composition, as well as the condition of the vegetation cover and the land use. The peak discharge (incidence of 100 years) from the river basin, Q_{max}, is 150.81 m³ s⁻¹and is suggesting the possibility of a large flood. The strength of the erosion process is medium, and the erosion type is surface erosion. The predicted soil losses were 1472 m³ yr⁻¹, specific, 250m³ km⁻² yr⁻¹. According to Babic et al (2003) from the "Jaroslav Cerni" Institute for the Development of Water Resources (JCI), the leading research organization in Serbia's water sector, real soil losses are 350 $m^3\ km^{\text{--}2}\ yr^{\text{--}1} for the Lim river$ basin. By using the IntErO software to estimate the soil losses per km² in 57 river basins of Polimlje, the average value was331.78 m³ km-2 yr-1(Spalevic, 2011). This study confirmed the findings of the other Balkan researchers that the EPM method of Professor Gavrilovic is a useful tool for calculating sediment yield in the South East Europe. EPM is embedded in the algorithm of IntErO computer-graphic method.

Acknowledgement

This research was funded by the Ministry of Science of Montenegro, Project: Soil erosion processes in the Polimlje Region, Montenegro.

- Barovic, G., Spalevic, V. (2015): Calculation of runoff and soil erosion intensity in the Rakljanska Rijeka watershed, Polimlje, Montenegro. Agriculture and Forestry 61(4): 109-115.
- Blinkov I. and Kostadinov S. 2010. Applicability of various erosion risk assessment methods for engineering purposes, BALWOIS 2010 Conference -Ohrid, Republic of Macedonia. 25 - 29 May 2010.
- 3. Boardman, J., 2006. Soil erosion science: reflections on the limitations of current approaches. Catena 68, 73–86.
- 4. Dimitrijevic MD. 1992. Coloured map of the Geology of Serbia, with overlay and legend. In: Geological Atlas of Serbia, 1: 2,000,000. Belgrade: Grafimex.
- 5. Fustic, B. and Djuretic, G., (2000): Soils of Montenegro. Biotechnical institute, University of Montenegro.
- 6. Fustic, B. and Spalevic. V.,(2000): Characteristics of erosion processes in the river basinof Daspic river. Agriculture and Forestry. 46(1-2): 5-17.
- Gazdic, M., Pejovic, S., Vila, D., Vujacic, D., Barovic, G., Djurovic, N., Tanaskovikj, V., Spalevic, V. (2015): Soil erosion in the Orahovacka Rijeka Watershed, Montenegro. Book of Proceedings.Sixth International Scientific Agricultural Symposium "Agrosym 2015".p: 1425-1432. DOI: 10.7251/AGSY15051425G
- 8. Madureiraa, L., Nunesb, L., Borgesc, J., Falcãod, A. (2011): Assessing forest management strategies using a contingent valuation approach and advanced visualisation techniques: A Portuguese case study. Journal of Forest Economics. Volume 17, Issue 4, December 2011, Pages 399–414.
- 9. Merritt, W.S., Letcher, R.A., Jakeman, A.J. (2003): A review of erosion and sediment transport models. Environmental Modelling & Software 18: 761–799.
- 10. Paroissien, J.B., Darboux, F., Couturier, A., Devillers, B., Mouillot, F., Raclot, D., Le Bissonnais, Y. 2015: A method for modeling the effects of climate and land use changes on erosion and sustainability of soil in a Mediterranean watershed (Languedoc, France). Journal of Environmental Management 150 (2015) 57-68.

References

- 11. Spalevic, V., Curovic, M., Barovic, G., Florijancic, T., Boskovic, I., Kisic, I. (2015a): Assessment of Sediment Yield in the Tronosa River Basin of Montenegro. The 9th International Symposium on Plant-Soil Interactions at Low pH.October 18-23, 2015, Dubrovnik, Croatia.
- 12. Spalevic, V., Curovic, M., Barovic, G., Vujacic, D., Djurovic, N. (2015b): Soil erosion in the River Basin of KisjeleVode, Montenegro. International conference: Land Quality and Landscape Processes, Keszthely, Hungary; 06/2015
- 13. Spalevic, V., Barovic, G., Vujacic, D., Bozovic, P., Kalac, I., Nyssen, J. (2015c): Assessment of soil erosion in the Susica River Basin, Berane Valley, Montenegro. International Conference on Soil, Tirana, Albania; 4-7 May, 2015.
- 14. Spalevic, V., Barovic, G., Mitrovic, M., Hodzic, R., Mihajlovic, G., Frankl, A. (2015d): Assessment of sediment yield using the Erosion Potential Method (EPM) in the Karlicica Watershed of Montenegro. International Conference on Soil, Tirana, Albania; 4-7 May, 2015.
- Spalevic, V., Curovic, M., Barovic, G., Vujacic, D., Tunguz, V., Djurovic, N. (2015e): Soil erosion in the River Basin of Provala, Montenegro. Agriculture and Forestry 61(4): 133-143.
- 16. Spalevic, V., Curovic, M., Andjelkovic, A., Djekovic, V., Ilic, S. (2014a): Calculation of soil erosion intensity in the Nedakusi Watershed of the Polimlje Region, Montenegro. International Scientific conference: Challenges in modern agricultural production, December 2014, Skopje, Macedonia.
- 17. Spalevic, V., Tazioli, A. Djekovic, V., Andjelkovic, A., and Djurovic, N. (2014b): Assessment of soil erosion in the Lipnica Watershed, Polimlje, Montenegro. The 5th International Symposium "Agrosym 2014", Jahorina, 23-26 October 2014, Bosnia and Herzegovina, p 723-729.
- 18. Spalevic, V., Hübl, J. Hasenauer, H. and Curovic, M. (2014c): Calculation of soil erosion intensity in the Bosnjak Watershed, Polimlje River Basin, Montenegro. The 5th International Symposium "Agrosym 2014", Jahorina, 23-26 October 2014, Bosnia and Herzegovina, p 730-738.
- Spalevic, V., Curovic, M., Billi, P., Fazzini,
 M. Frankl, A., and Nyssen, J. (2014d): Soil

- erosion in the ZimPotok Watershed, Polimlje River Basin, Montenegro. The 5th International Symposium "Agrosym 2014", Jahorina, 23-26 October 2014, Bosnia and Herzegovina, p 739-747.
- 20. Spalevic, V., Djurovic, N., Mijovic, S., Vukelic-Sutoska, M., Curovic, M. (2013a): Soil Erosion Intensity and Runoff on the Djuricka River Basin (North of Montenegro). Malaysian Journal of Soil Science, Vol. 17: p.49-68.
- 21. Spalevic, V., Curovic, M. Tanaskovik, V., Oljaca, M., Djurovic, N. (2013b): The impact of land use on soil erosion and runoff in the Krivaja river basin in Montenegro. The First International Symposium on Agricultural Engineering, 4th 6th October 2013, Belgrade–Zemun, Serbia, VI: 1-14.
- 22. Spalevic, V., Nyssen, J., Curovic, M., Lenaerts, T., Kerckhof, A., Annys, K. Van Den Branden, J., Frankl, A. (2013c): The impact of land use on soil erosion in the river basin Boljanska Rijeka in Montenegro. In proceeding of the 4th International Symposium "Agrosym 2013". p. 54-63.
- 23. Spalevic, V., Curovic, M., Uzen, N., Simunic, I., Vukelic-Shutoska, M. (2013d): Calculation of soil erosion intensity and runoff in the river basin of Ljesnica, Northeast of Montenegro. In proceeding of the 24th International Scientific-Expert Conference on Agriculture and Food Industry, Sarajevo, Bosnia and Herzegovina.
- 24. Spalevic, V. (2011): Impact of land use on runoff and soil erosion in Polimlje. Doctoral thesis, Faculty of Agriculture of the University of Belgrade, Serbia, p 1-260.
- 25. Spalevic V., Dlabac A., Spalevic B., Fustic B., Popovic V. (2000): Application of computer graphic methods in the research of runoff and intensity of ground erosion I program "River basins". Agriculture and Forestry. 46(1-2): 19-36.
- 26.Spalevic, V. (1999): Application of computer-graphic methods in the studies of draining out and intensities of ground erosion in the Berane valley. Master thesis.Faculty of Agriculture of the University of Belgrade, Serbia, p.1-131.
- 27.Xu, J. X. 2006. Effect of the changing rural socio-economic factors on sediment yield

- of the Jialinjiang River Basin. Journal of Mountain Science, 24(4), 385-394..
- 28. Vujacic, D., Spalevic, V. (2015): Assessment of runoff and soil erosion in the Radulicka Rijeka Watershed, Polimlje, Montenegro. The 6th International Symposium Agrosym 2015, Jahorina, 15-18 October 2015, Bosnia and Herzegovina.
- 29. Zivaljevic M. (1989): TumacGeoloskekarte SR Crne Gore, 1:200 000; PosebnaizdanjaGeoloskogglasnika, Knjiga VIII, Titograd.